Pop-Facts® Senior Life | Population & Race



Trade Area: 9710 Scranton Rd - 1 mi.

65+ POPULATION	65+ ETHNICITY	POPULATION BY AGE & SEX	
68	€Ø⊃ 0.4%	65+ 32 % Comp: 4.7	65+ 36 % Comp: 5.3
85+ POPULATION	Index:25	85+ 1	85+ 4
5		% Comp: 0.1	% Comp: 0.6
	Hispanic/Latino	Male	Female

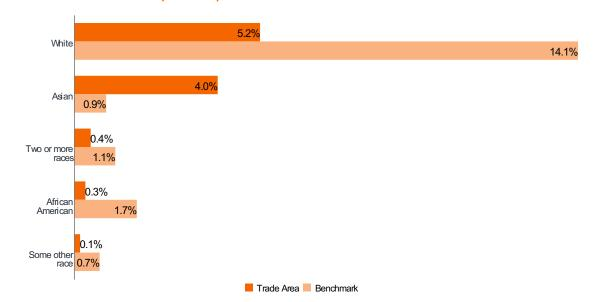
POPULATION BY AGE

Age	Count	%	Index
45 - 54	53	7.8	65
55 - 64	57	8.4	67
65 - 74	46	6.8	63
75 - 84	17	2.5	43
85+	5	0.7	37

POPULATION BY HOUSEHOLDER AGE

Age	Count	%	Index
45 - 54	34	13.7	81
55 - 64	53	21.4	115
65 - 74	28	11.3	66
75 - 84	13	5.2	56
85+	3	1.2	38

POPULATION BY RACE (AGE 65+)*



Benchmark: USA

© 2023 Claritas, LLC. All rights reserved. Source: ©Claritas, LLC 2023. (https://claritas.easpotlight.com/Spotlight/About/3/2023)

Index Colors:	<80	80 - 110	110+
---------------	-----	----------	------

^{*}Top 5 variables chosen from percent composition ranking

Pop-Facts® Senior Life | Housing & Workforce



Trade Area: 9710 Scranton Rd - 1 mi.

HOUSING TENURE



45.1% Index:79



50.4%

Index: 137

MEDIAN HOUSING VALUE



\$797,882

Index: 249

OCCUPATIONAL CLASS*



91.0% Index: 148

White Collar

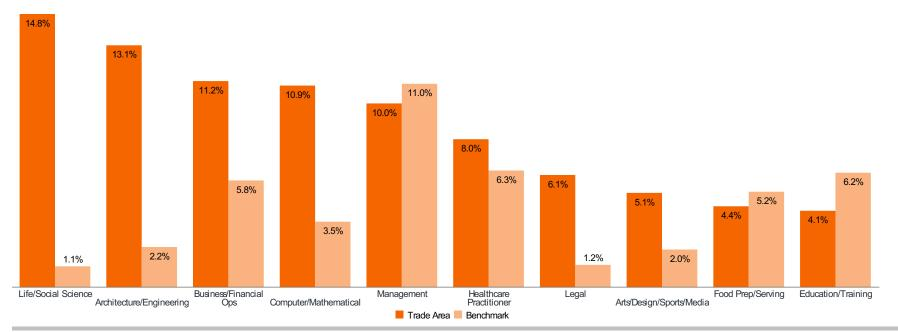
UNEMPLOYMENT RATE



5.1% Index:84

Percent of labor force unemployed

OCCUPATION: TOP 10*



Benchmark: USA

© 2023 Claritas, LLC. All rights reserved. Source: ©Claritas, LLC 2023. (https://claritas.easpotlight.com/Spotlight/About/3/2023)

Index Colors: <80 80 - 110 110+

Pop-Facts® Senior Life | Affluence



Trade Area: 9710 Scranton Rd - 1 mi. **65+ Median HH Income:** \$139,078

AGE 65-74: MEDIAN HH INCOME

\$

\$114,357

Index:170

AGE 65-74: HOUSEHOLD INCOME DISTRIBUTION



AGE 75-84: MEDIAN HH INCOME



\$116,789

Index:254

AGE 75-84: HOUSEHOLD INCOME DISTRIBUTION



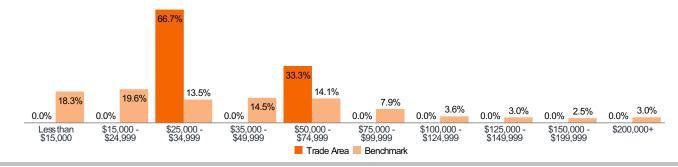
AGE 85+: MEDIAN HH INCOME



\$32,268

Index: 95

AGE 85+: HOUSEHOLD INCOME DISTRIBUTION

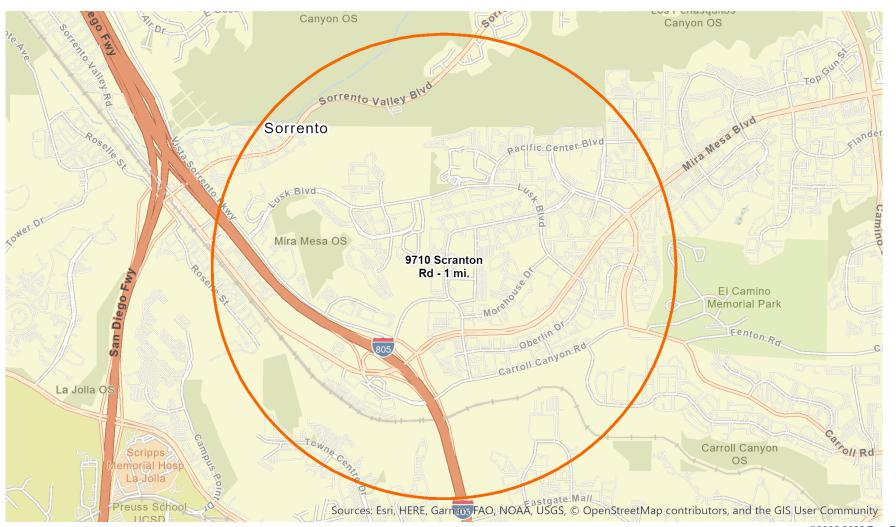


Benchmark: USA © 2023 Claritas, LLC. All rights reserved. Source: @Claritas, LLC 2023. (https://claritas.easpotlight.com/Spotlight/About/3/2023)

Pop-Facts® Senior Life | Map

claritas

Trade Area: 9710 Scranton Rd - 1 mi.



Pop-Facts® Senior Life | Population & Race



Female

Trade Area: 9710 Scranton Rd - 3 mi.

65+ POPULATION	65+ ETHNICITY		POPULATION	BY AGE & SEX		
9,617	€Øጋ	0.7%	65+	4,260 % Comp: 4.6	65+	5,357 % Comp: 5.8
85+ POPULATION		Index:40	85+	469	85+	820
1,289			031	% Comp: 0.5	031	% Comp: 0.9

POPULATION BY AGE

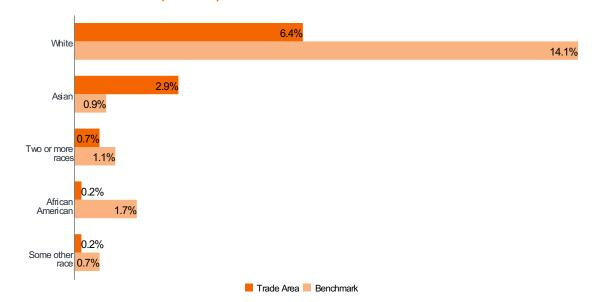
Age	Count	%	Index
45 - 54	9,310	10.1	84
55 - 64	7,656	8.3	66
65 - 74	5,336	5.8	53
75 - 84	2,991	3.2	56
85+	1,289	1.4	70

POPULATION BY HOUSEHOLDER AGE

Age	Count	%	Index
45 - 54	5,268	15.9	95
55 - 64	4,184	12.6	68
65 - 74	3,129	9.5	56
75 - 84	1,740	5.3	56
85+	737	2.2	69

POPULATION BY RACE (AGE 65+)*

Hispanic/Latino



Male

Benchmark: USA

© 2023 Claritas, LLC. All rights reserved. Source: ©Claritas, LLC 2023. (https://claritas.easpotlight.com/Spotlight/About/3/2023)

Index Colors:	<80	80 - 110	110+
---------------	-----	----------	------

^{*}Top 5 variables chosen from percent composition ranking

Pop-Facts® Senior Life | Housing & Workforce



Trade Area: 9710 Scranton Rd - 3 mi.

HOUSING TENURE



33.6%

Index:59



63.6%

Index: 173

MEDIAN HOUSING VALUE



\$1,072,324

Index: 334

OCCUPATIONAL CLASS*



82.9%

Index: 135

White Collar

UNEMPLOYMENT RATE

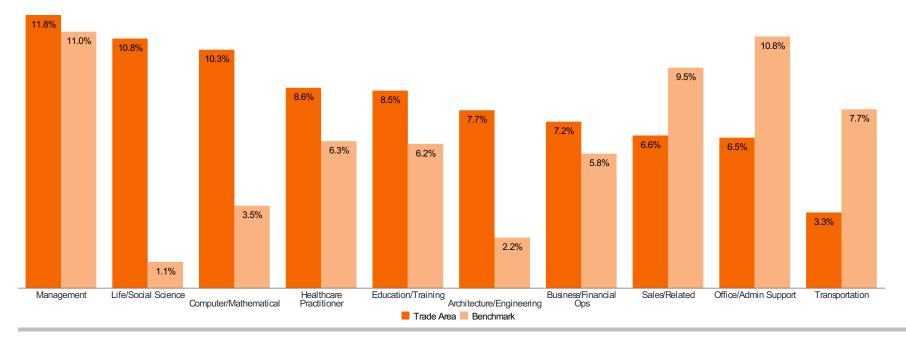


6.0%

Index:101

Percent of labor force unemployed

OCCUPATION: TOP 10*



Benchmark: USA

© 2023 Claritas, LLC. All rights reserved. Source: ©Claritas, LLC 2023. (https://claritas.easpotlight.com/Spotlight/About/3/2023)

Index Colors: <80 80 - 110 110+

Pop-Facts® Senior Life | Affluence



Trade Area: 9710 Scranton Rd - 3 mi. 65+ Median HH Income: \$112,443

AGE 65-74: MEDIAN HH INCOME

AGE 65-74: HOUSEHOLD INCOME DISTRIBUTION



\$110,113

Index:164



AGE 75-84: MEDIAN HH INCOME

AGE 75-84: HOUSEHOLD INCOME DISTRIBUTION



\$74,528

Index:162



AGE 85+: MEDIAN HH INCOME

AGE 85+: HOUSEHOLD INCOME DISTRIBUTION



\$54,440

Index: 161



© 2023 Claritas, LLC. All rights reserved. Source: ©Claritas, LLC 2023. (https://claritas.easpotlight.com/Spotlight/About/3/2023)

Index Colors: <80 80 - 110 110+

Benchmark: USA

Pop-Facts® Senior Life | Map

claritas

Trade Area: 9710 Scranton Rd - 3 mi.



Pop-Facts® Senior Life | Population & Race



Trade Area: 9710 Scranton Rd - 5 mi.

CE .			ATION!
דכט	וטי	PUL	ATION

36,902

85+ POPULATION

4,308

65+ ETHNICITY



1.2% Index:67

Hispanic/Latino

POPULATION BY AGE & SEX

16,541 65+

% Comp: 6.7

1,643 85+ % Comp: 0.7

Male

20,361 65+

% Comp: 8.3

2,665 85+

% Comp: 1.1

Female

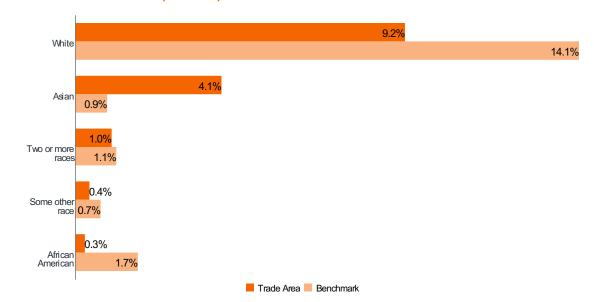
POPULATION BY AGE

Age	Count	%	Index
45 - 54	29,841	12.1	101
55 - 64	27,461	11.2	89
65 - 74	20,901	8.5	78
75 - 84	11,693	4.8	82
85+	4,308	1.8	88

POPULATION BY HOUSEHOLDER AGE

Age	Count	%	Index
45 - 54	15,727	18.2	108
55 - 64	14,439	16.7	90
65 - 74	11,503	13.3	78
75 - 84	6,516	7.6	81
85+	2,419	2.8	87

POPULATION BY RACE (AGE 65+)*



Benchmark: USA

© 2023 Claritas, LLC. All rights reserved. Source: ©Claritas, LLC 2023. (https://claritas.easpotlight.com/Spotlight/About/3/2023)

*Top 5 variables chosen from percent composition ranking	Index Colors:	<80	80 - 110	110+
,				110

Pop-Facts® Senior Life | Housing & Workforce



Trade Area: 9710 Scranton Rd - 5 mi.

HOUSING TENURE



48.4% Index:85

Rent

48.1%

Index: 131

MEDIAN HOUSING VALUE



\$1,067,614

Index: 333

OCCUPATIONAL CLASS*



79.4% Index: 129

White Collar

UNEMPLOYMENT RATE

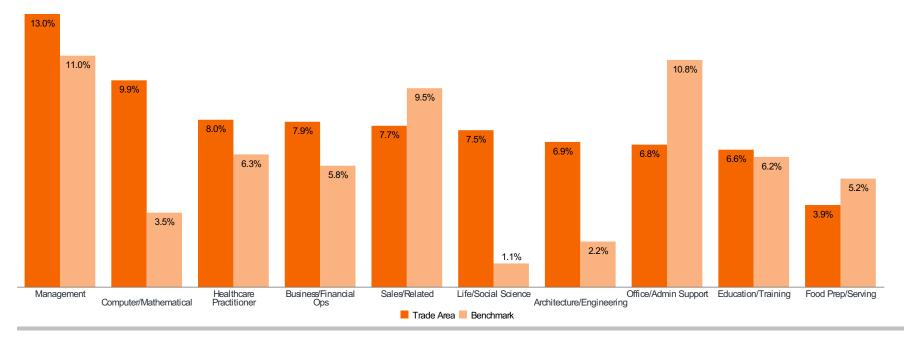


6.3%

Index:105

Percent of labor force unemployed

OCCUPATION: TOP 10*



Benchmark: USA

© 2023 Claritas, LLC. All rights reserved. Source: ©Claritas, LLC 2023. (https://claritas.easpotlight.com/Spotlight/About/3/2023)

Index Colors:	<80	80 - 110	110+
---------------	-----	----------	------

Pop-Facts® Senior Life | Affluence



Trade Area: 9710 Scranton Rd - 5 mi. **65+ Median HH Income:** \$124,133

AGE 65-74: MEDIAN HH INCOME

AGE 65-74: HOUSEHOLD INCOME DISTRIBUTION



\$113,832

Index:170



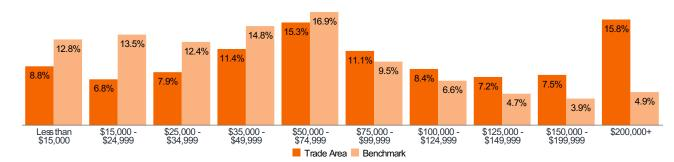
AGE 75-84: MEDIAN HH INCOME

AGE 75-84: HOUSEHOLD INCOME DISTRIBUTION



\$74,709

Index:162



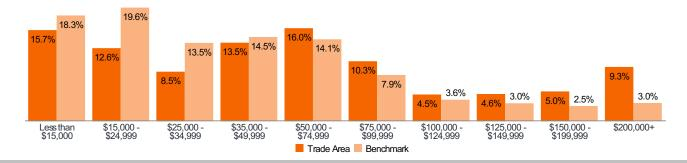
AGE 85+: MEDIAN HH INCOME

AGE 85+: HOUSEHOLD INCOME DISTRIBUTION



\$49,703

Index: 147

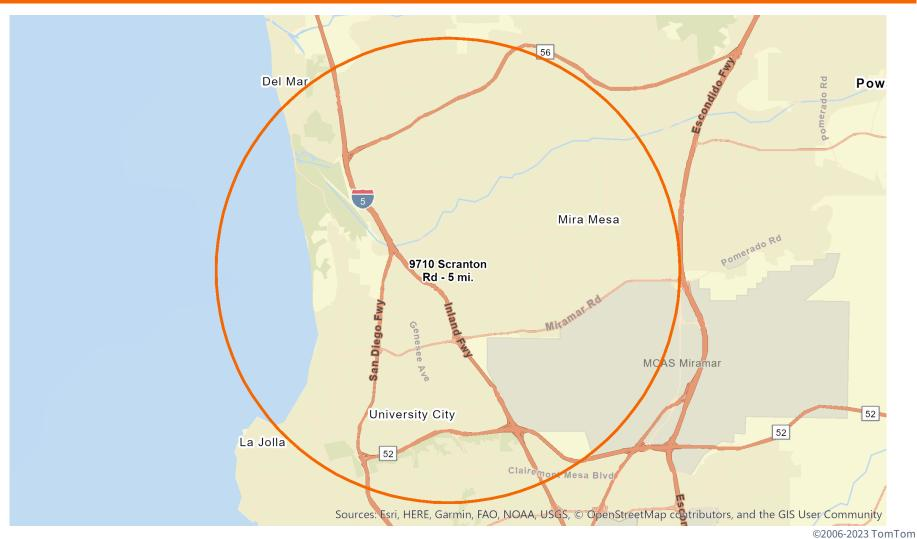


Benchmark: USA © 2023 Claritas, LLC. All rights reserved. Source: ©Claritas, LLC 2023. (https://claritas.easpotlight.com/Spotlight/About/3/2023)

Pop-Facts® Senior Life | Map



Trade Area: 9710 Scranton Rd - 5 mi.



Report Details

Name: Pop-Facts® Senior Life Demographic Executive Report 2024

Date / Time: 12/29/2023 1:38:50 PM

Workspace Vintage: 2024

Trade Area

Name	Level	Geographies
9710 Scranton Rd - 1 mi.		N/A
9710 Scranton Rd - 3 mi.		N/A
9710 Scranton Rd - 5 mi.		N/A

Benchmark

Name	Level	Geographies
USA	Entire US	United States

DataSource

Product	Provider	Copyright
Claritas Pop-Facts® Premier 2024	Claritas	©Claritas, LLC 2023 (https://claritas.easpotlight.com/Spotlight/About
SPOTLIGHT Pop-Facts® Premier 2024, including 2000 and 2010 US Census, 2024 estimates and 2029 projections	Claritas	© 2023 Claritas, LLC. All Rights Reserved. Pop-Facts is a registered trademark of Claritas, LLC. (https://claritas.easpotlight.com/Spotlight/About